

# Holt Pit Fill Management Plan Rice Commercial Group Ltd.

Presentation to Council October 20, 2020



### **Table of Contents**

- **Project Objectives** | Katrina McCullough, RPP
- Development of the Fill Management Plan | Katrina McCullough, RPP
- **Planning Justification** | Katrina McCullough, RPP
- Fill Quality and Protocols | Tom Guoth, P.Eng.
- **Transportation** | Roland Roovers, P.Eng.



#### **Overview of Fill Management Plan**



Proposed Fill Management Plan available on dedicated page on Town website

(http://www.eastgwillimbury.ca/About\_Us/Public\_Notices/Town\_ Notices/Fill\_Management\_Plan\_-\_18725\_McCowan\_Road.htm)

- Project Purpose and Agricultural Justification
- Planning and Legislation Conformity
- Operations and Site Control
- Fill Management
  - Soil Standards
  - Fill Importation and Placement Protocols
  - Source Site Assessment
  - Tracking and Documentation
  - Qualified Persons Responsibilities
- Environmental Protection
  - Surface Water
  - Groundwater management and monitoring
  - Erosion control
  - Traffic management
  - Dust and mud control
  - Tree protection
  - Noise management
- Summary of Consultation
- Reporting
- Complaint Procedures
- Risk Management and Continuous Improvement



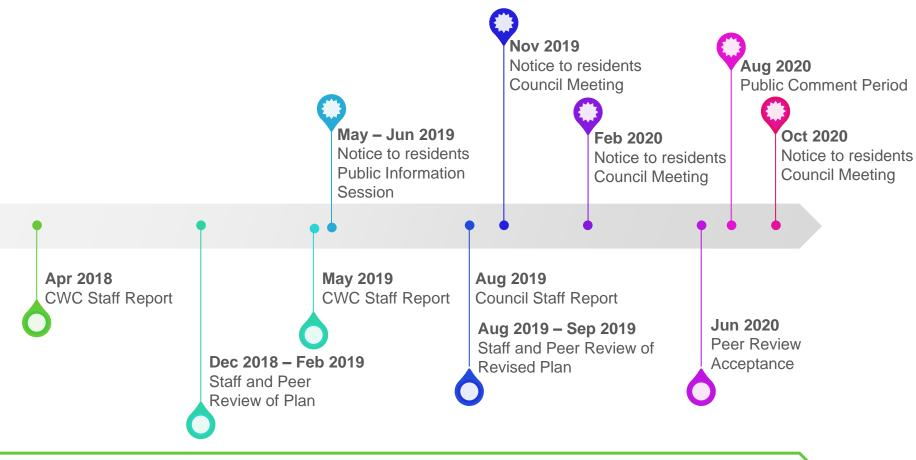
# **Project Objectives**

- Return extraction area to original grade for agricultural use
- Import approximately 1.2 million cubic meters over 2 phases over a 3 to 7 year period.
  - Phase 1: Stage 1
  - Phase 2: Stages 2 & 3
- Best-in-class fill operation, exceeding requirements of:
  - New Provincial Excess Soils Regulations, recognize soil as a resource and not waste
  - Town's Fill Bylaw, including existing and proposed changes to reflect new excel soil regulations





### **Development of the Fill Management Plan**

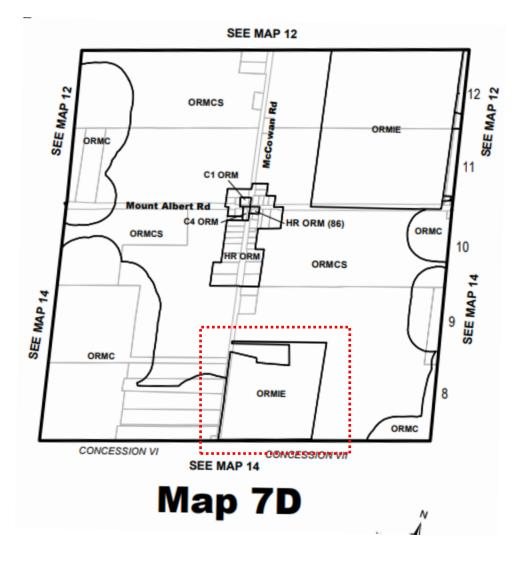


Aug 2017 - Sep 2020 Meetings and Correspondence with Town, York Region and LSRCA

Proposed Fill Management Plan, all presentations, staff reports and "Fact Sheet" available on dedicated page on Town website (<u>http://www.eastgwillimbury.ca/About\_Us/Public\_Notices/Town\_Notices/Fill\_Management\_Plan\_-\_18725\_McCowan\_Road.htm</u>)

### **Planning** Justification

- **ORMIE Zoning**: commercial fill operation a permitted use.
- **Fill By-Law** facilitates responsible soil reuse, while minimizing risk to the environment and the public.
  - Fill Plan exceeds the By-Law
  - Fill Plan outlines how impacts to the environment and community will be minimized
- Preference for fill from local development - fulfilling need for well-run local fill sites.





### **Planning** Justification

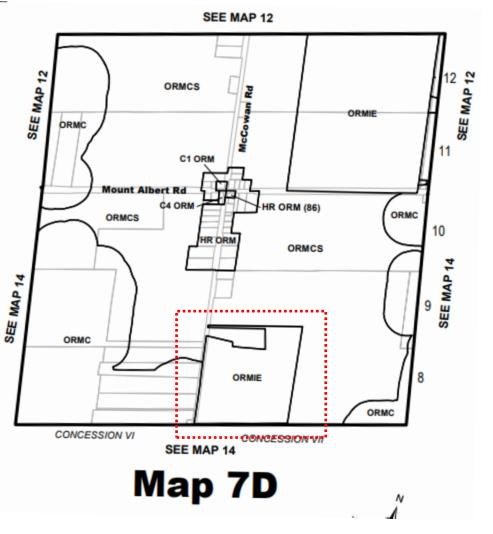
#### Table 13A - Permitted Uses in Oak Ridges Moraine Zones

Use	ORMC	ORMCL	ORMCS	ORMIE
Existing agricultural uses, buildings or structures (which existed on November 15, 2001)	x	x	X	х
New agricultural uses			X	Х
New agriculture <b>buildings</b> or structures	X (4)	X (4)	<mark>X (</mark> 3)	X (3)
Farm produce outlet (3)(5)	X		Х	
Fish, wildlife and <b>forest</b> management	x	X	X	x
One single detached dwelling (1)	x		X	х
Accessory uses, buildings and structures (2)	x	x	X	х
Bed and breakfast establishment (2)	x		x	X
Home business (2)	X		X	X



107

Use	ORMC	ORMCL	ORMCS	ORMIE
Mineral aggregate				Х
Commercial fill operation for the purpose of site restoration				X





### **Purpose and Justification - Summary**

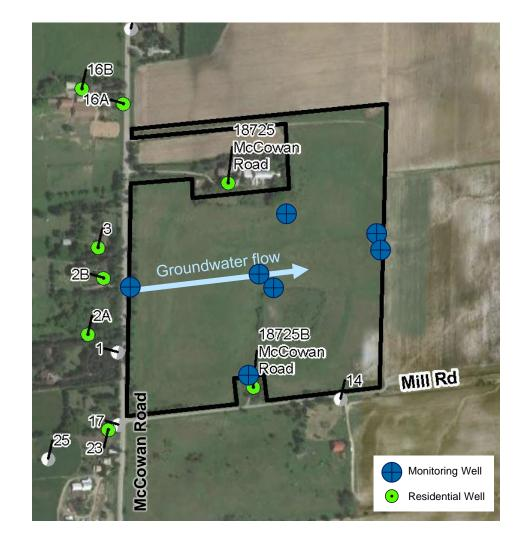
The proposed Fill Management Plan:

- Allows site to return to former agricultural use
- Exceeds new Excess Soil Regulations and Fill Bylaw
- Revised to address comments raised by staff, residents, Council, and Peer Reviewer
- Complies with Zoning By-Law permitted uses



### **Environment - Groundwater**

- Residential well survey
- Monitoring wells installed
- Groundwater flow is in an easterly direction
- Residential wells are upgradient (e.g up hill) from Holt Site
- On-going monitoring levels and quality





## **Environment - Fill Management**

Oversight by GHD Qualified Person (QP) as defined under O Reg 153/04



Site tracking, monitoring and protocols go above and beyond existing and future provincial Excess Soil regulations, coming into effect January 2021



### **Environment – Fill Management Plan Comparison to Regulation and By-Law**

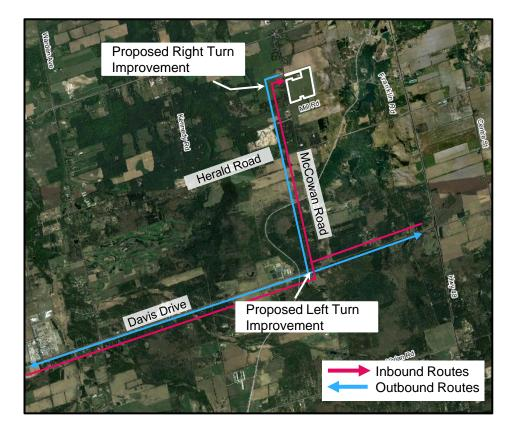
Protocol	Town Fill Bylaw	Regulation 406/19 Requirements	Holt Pit Protocols Meets or Exceeds?
Acceptance Standard	Ontario Regulation 153/04 (less stringent)	Table 2.1 - Potable	Table 1 – within 3 m of base of Pit Table 2.1 (New Regulation) – Potable, above 3m of base of pit
Review of background documentation by QP	$\checkmark$		$\checkmark$
Soil Acceptance	$\checkmark$	$\checkmark$	$\checkmark$
Tracking		$\checkmark$	$\checkmark$
Inspection of soil		$\checkmark$	$\checkmark$
Soil Placement – inspection, field screening, audit sample and survey			$\checkmark$
Groundwater Monitoring	$\checkmark$		$\checkmark$
QP Oversight	$\checkmark$		$\checkmark$

### **Environment - Summary**

- Redundancy built into entire fill acceptance process
- Exceeds new excess soil regulations requirements
- Adverse impacts to the environment are not anticipated due to:
  - Rigorous screening of source site and fill management protocols in this plan
  - Area wells are upgradient groundwater at Site flows away from them



#### **Transportation – Intersection Improvements**

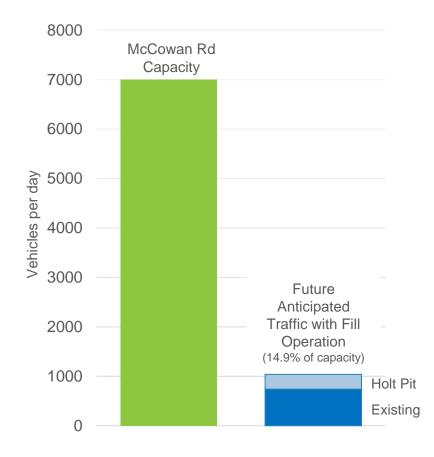


Several improvements proposed to improve traffic operations at site and in community:

- Left turn lane addition on Davis Drive at McCowan Road
- Right turn taper at Site entrance
- Radar speed signs in both directions south of the Site
- Cameras at site entrance
- All-way stop has been installed at Herald Road and McCowan Road



#### **Transportation – McCowan Road**

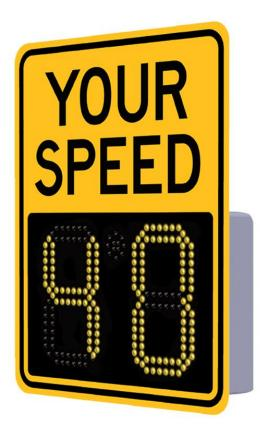


- As requested by the Town and residents, the maximum number of permitted trucks reduced from 200 to 150 trucks per day
- Regional Roads designated for this type of use
- McCowan Road has capacity to accommodate traffic from Holt Pit



#### **Transportation – McCowan Road**


- Recent speed studies found average truck speed on McCowan Road less than posted speed
- Measures to manage driver behaviour:
  - Cameras at site entrance pointed at road
  - Radar speed signs with cameras
  - Escalating corrective measures for drivers





### **Transportation Summary**

- Several improvements proposed to improve traffic operations at site and in community
- McCowan Road can accommodate 150 trucks per day without impacting traffic operations
- Several measures to manage driver behaviour, including cameras at site entrance, radar speed signs, and escalating corrective measures, including barring drivers from site.





### **What We Heard and What We're Doing**

#### **Concern about Volume and Speed of Trucks**

- Number of trucks permitted reduced from 200 to 150 per day
- Radar speed signs with cameras
- Video surveillance cameras at Site entrance directed to McCowan Road
- Four-way stop at Herald Road and McCowan Road

#### How will Rice and the Town Control Fill Quality

• Qualified Person representative will be on-Site while fill is being imported

#### **Concern About Visual and Noise Impacts**

• Additional berm on the northern property boundary.

#### **How Will the Town Enforce Rules**

- Sign at Site entrance with Rice/GHD 24/7 toll free number
- Permit will be issued in two phases



# Closing

#### **Project Objectives**

- Fill Management Plan compliant with zoning and Fill By-Law
- Contributes to Town objectives of providing local sites to reuse excess soil, limit soil sent to landfills and reduce illegal dumping.

#### **Development of the Fill Management Plan**

• Plan developed through a consultative process that has addressed comments from Council, staff, other government agencies, the peer reviewer and residents

#### **Fill Quality and Protocols**

• Fill management protocols go above and beyond current and new regulations.

#### Transportation

- McCowan Road has capacity to accommodate additional trucks generated by Site.
- Robust reporting, complaint procedure and corrective measures embedded in Plan.



# Thank you

 This presentation and the Proposed Fill Management Plan are available on the project webpage: <a href="http://www.eastgwillimbury.ca/About\_Us/Public\_Notices/Town\_Notices/Fill\_Management\_Plan\_-\_18725\_McCowan\_Road.htm">http://www.eastgwillimbury.ca/About\_Us/Public\_Notices/Town\_Notices/Fill\_Management\_Plan\_-\_18725\_McCowan\_Road.htm</a>

About Us > Public Notices > General Notices

 Additional public comments will be received until November 3. Please direct comments to Tyler Dukovic (<u>tdukovic@eastgwillimbury.ca</u>) and Katrina McCullough (<u>katrina.mccullough@ghd.com</u>)





# www.ghd.com